

Strategic Planning Committee

3rd November 2022

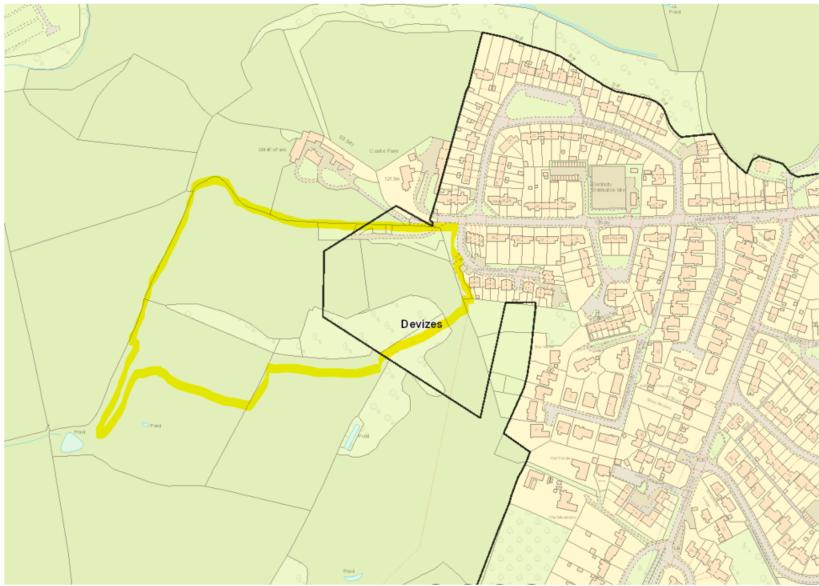
7a) PL/2022/00867 - Land West of Hillworth Road / John Rennie Close, Devizes, Wiltshire, SN10 5HD

Outline planning application for residential development of up to 59 dwellings together with access and associated works. (mix of units to be determined by Reserved Matters) - All matters reserved except access. **Recommendation: Approve with Conditions**





Site Location Plan



Site Location Plan defining the Settlement boundary

Site location – bold black line equates to settlement boundary for Devizes.

Illustrative Masterplan



6. Mix of open market and affordable homes across the

development to deliver an inclusive community

12. Street structure to provide framed views to borrowed

landscape, and to deliver a low-speed environment

13. Footlink/maintenance track to lower landscape area

14. Footpath along the northern edge

- 19. Landscape edge with new and retained planting to soften
- long-range views (and accommodate terminal tower if required) 20. Landscape to soften pumping station and accommodate cordon sanitaire
- 21. Green conidor accommodating underground power cables (accommodating eastern terminal lower if required)
- 22. Green contdor with thee and boundary planting to soften rootscape and provide north to south visual green link

Site Sections

SITE SECTIONS


These site sections illustrate the site's current landform, which is a relatively level area of higher land close to Hillworth Road which slopes, at increasing gradients, to the south and west.

The topography offers an exciting opportunity to deliver a site-specific design solution, with new homes and public spaces benefiting from extensive views over the adjoining countryside.













Photos of site





Photos of the site



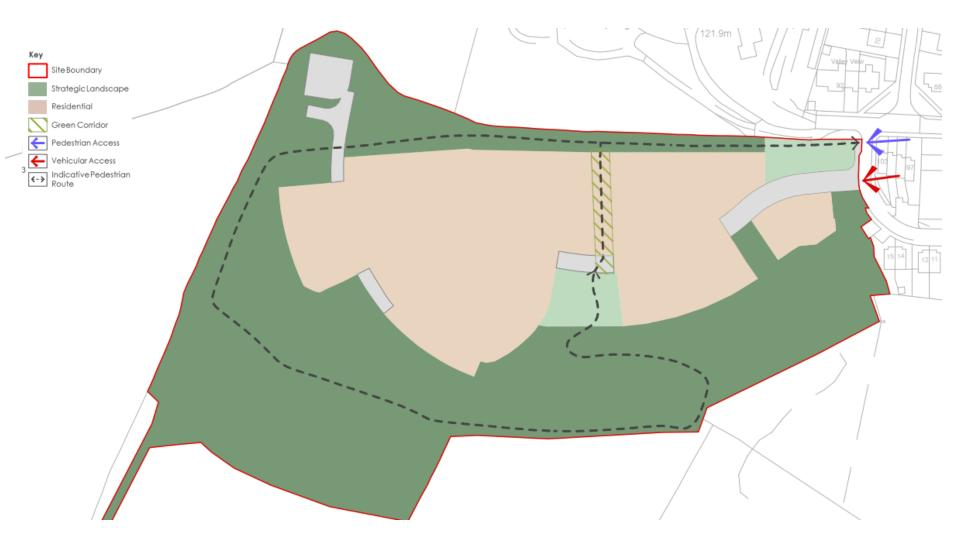
The planted bank seen from the lower southern area



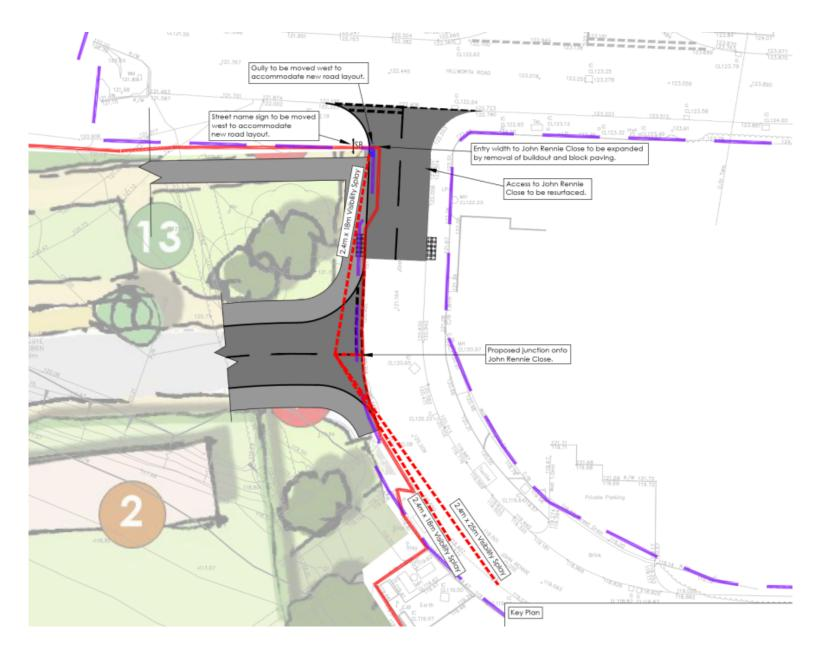
The north-western corner of the site is crossed by powerlines which are to be undergrounded



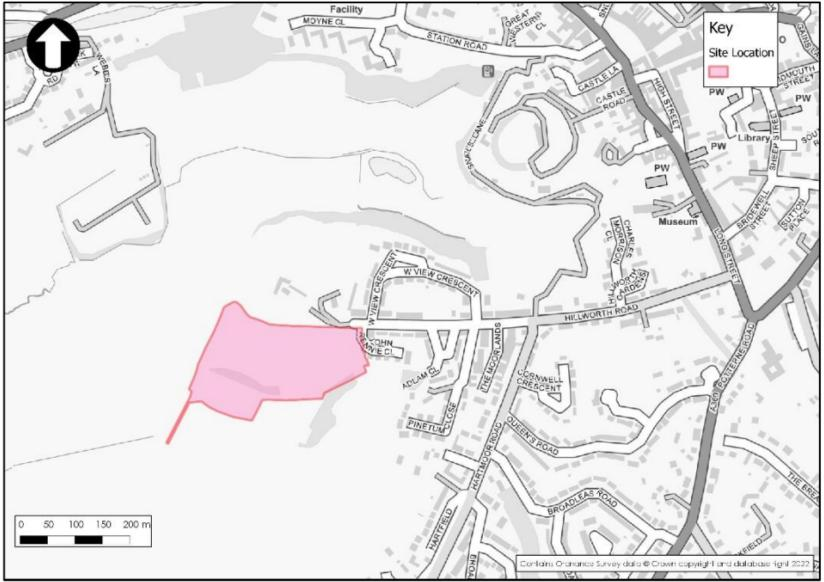
Access and movement parameter plan



Highways Access Plan



Local Road Network



Photos of local highway



Ecological Parameters Plan



7b) PL/2021/04774 - Land off Coate Road, Devizes

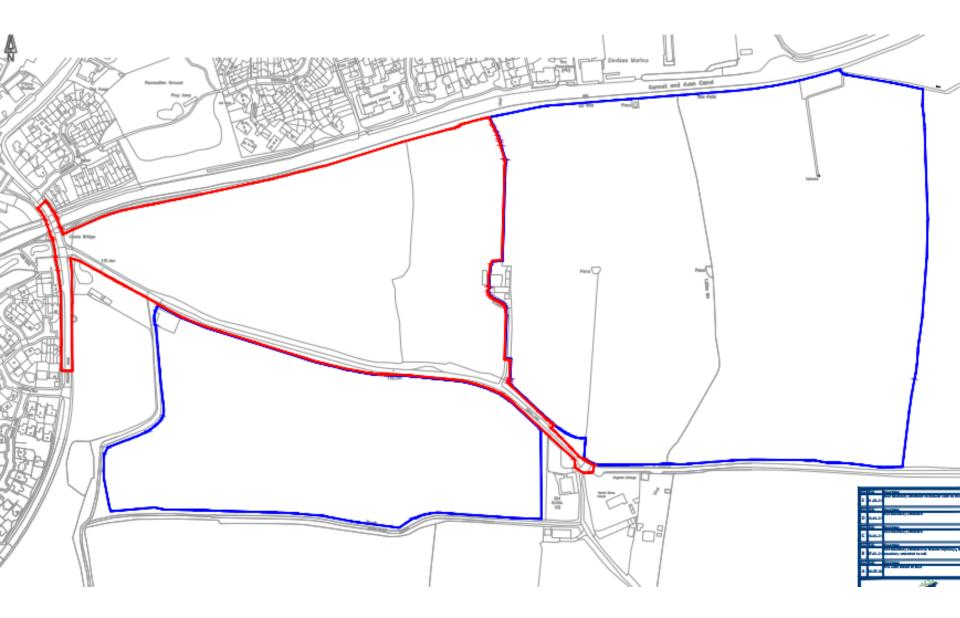
Residential development (up to 200 dwellings), a local centre of 0.3ha (0.75 acres) (comprising commercial business and service uses (Use Class E), drinking establishment and hot food takeaway (Sui Generis) with a GIA limit of 1,000 sqm of which no more than 725 sqm (GIA) shall be used for retail (Class E(a)). No single retail (Class E(a)) unit shall comprise of more than 325 sqm (GIA)). Associated works, infrastructure, ancillary facilities, open space and landscaping.' Vehicular access from Windsor Drive with the western end of Coate Road re-aligned to form the minor arm of a junction with the site access road.

Recommendation: Approve with Conditions





Site Location Plan



LOCATION PLAN



AERIAL VIEW

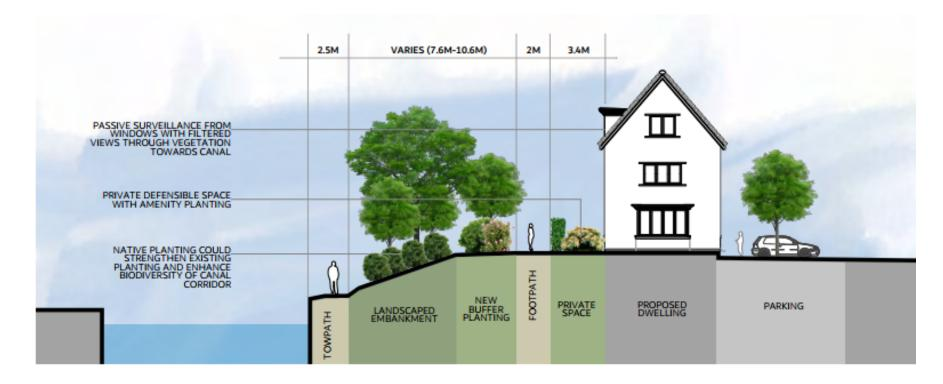


INDICATIVE MASTERPLAN



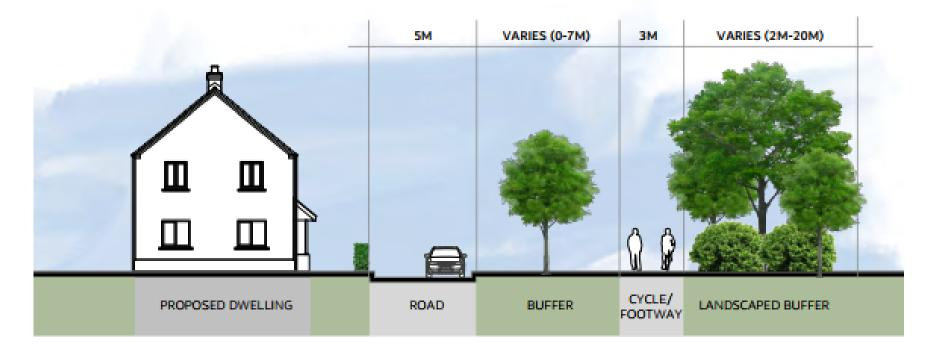
LOCAL CENTRE – INDICATIVE LAYOUT

SECTION A/A - CANAL FRONTAGE



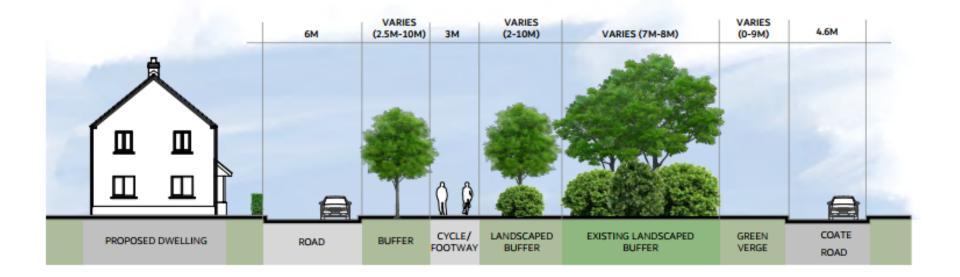
INDICATIVE LANDSCAPE CROSS SECTION – CANAL FRONTAGE

SECTION B/B - EASTERN BOUNDARY



INDICATIVE LANDSCAPE CROSS SECTION – EAST BOUNDARY

SECTION C/C - SOUTHERN BOUNDARY



INDICATIVE LANDSCAPE CROSS SECTION – COATE ROAD



VIEW NORTHWARDS TO HOUSING ON THE OPPOSITE SIDE OF THE CANAL



COATE ROAD (SITE ON RIGHT HAND SIDE)



COATE ROAD – VIEW NW TO JUNCTION WITH WINDSOR DRIVE



VIEW FROM COATE ROAD THROUGH GATEWAY INTO SE CORNER OF SITE



VIEW WESTWARDS WITHIN THE SITE TOWARDS COATE BRIDGE (CANAL ON



Strategic Planning Committee

3rd November 2022